

Department of **Planning**, Lands and Heritage

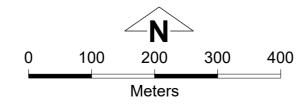
This electronic planning map has been prepared and made available for public inspection by the Western Australian Planning Commission pursuant to section 267B of the Planning and Development Act 2005. Whilst all care has been taken to accurately portray the original map, spatial data can be subject to modification over time. If you wish to use a copy of this map in any proceedings, a copy certified by the Commission (or its delegates) under section 267C is evidence of the contents of the electronic map or a part of the map. If you have questions about the publication or certification of a map, or suspect any omissions or errors in this electronic planning map, please advise the Department of Planning, Lands and Heritage at spatialdata@dplh.wa.gov.au

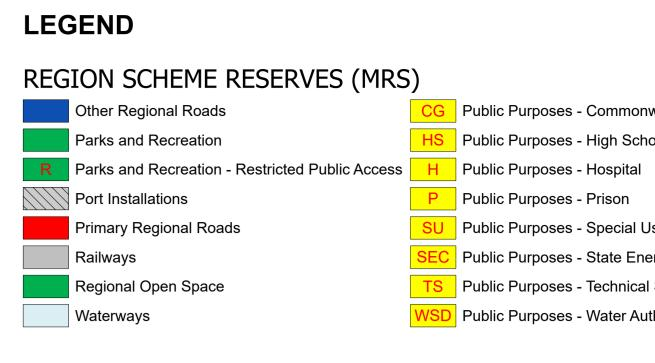
© 2025 Western Australian Land Information Authority Location information data licensed from Western Australian Land Information Authority (WALIA) trading as Landgate. Copyright in the location information data remains with WALIA. WALIA does not warrant the accuracy or completeness of the location information data or its suitability for any particular purpose.

Produced by Data Analytics, Department of Planning, Lands and Heritage.

City of Rockingham

Town Planning Scheme No. 2 (District Scheme)





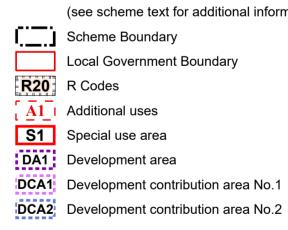
LOCAL SCHEME RESERVES

	Civic and cultural
AB	Civic and cultural : Community buildings
FC	Civic and cultural : Family centre
Н	Civic and cultural : Hall
IHC	Civic and cultural : Infant health clinic
L	Civic and cultural : Library
	Local roads

LOCAL SCHEME ZONES

	Commercial
	Community purposes
AP	Community purposes : Aged persons accommodations
СМ	Community purposes : Child minding centre
CH	Community purposes : Church
FS	Community purposes : Fire station
HI	Community purposes : Historical site
Н	Community purposes : Hospital
NH	Community purposes : Nursing home
NH/AP	Community purposes : Nursing home/aged persons accom
PS	Community purposes : Primary school
PS/HS	Community purposes : Primary school/high school
RI	Community purposes : Religious institution
SU	Community purposes : Special use
YC	Community purposes : Youth camp

OTHER CATEGORIES



A1 Additional uses

No zone

City of Rockingham

Town Planning Scheme No. 2 (District Scheme)

MAP OVERVIEW

Authorised: T.Servaas

Plot Date: 10 March 2025

G.Gazette: 19/11/2004

Town Planning Scheme Map No. 11 of 19 MAP: Beacher Point Port Kennedy Locality

