

4 GOVERNMENT OF WESTERN AUSTRALIA

Lands and Heritage

Department of **Planning**, Planning commission pursuant to section 267B of the Planning and Development Act 2005. Whilst all care has been taken to accurately portray the original map, spatial data can be subject to modification over time. If you wish to use a copy of this map in any proceedings, a copy certified by the Commission (or its delegates) under section 267C is evidence of the contents of the electronic map or a part of the map.

If you have questions about the publication or certification of a map, or suspect any omissions or errors in this electronic planning map, please advise the Department of Planning, Lands and Heritage at spatialdata@dplh.wa.gov.au

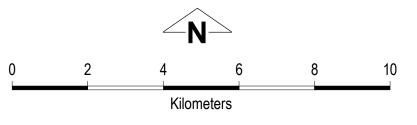
Produced by Data Analytics,

Department of Planning, Lands and Heritage. Base Information Supplied by the Western Australian Land Information Authority, SLIP 1180-2020-1

Shire of Chapman Valley

Local Planning Scheme No. 3

(District Scheme)



LEGEND


LOCAL SCHEME RESERVES



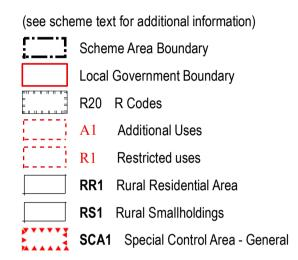
District Distributor Road Environmental Conservation Local Distributor Road Local Road Primary Distributor Road

Public Open Space Public Purposes CE Cemetery Education Emergency Services Infrastructure Services

LOCAL SCHEME ZONES



OTHER CATEGORIES

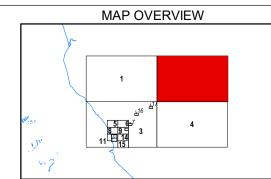


SCA2 SCA3	
No Zone	
Waterbodies	

VERSION No 1

Shire of Chapman Valley

Local Planning Scheme No. 3 (District Scheme)



Authorised: T.Servaas

Plot Date: 04 November 2020

G.Gazette: Tuesday, 23 July 2019

Local Planning Scheme Map No. 2 of 17 MAP: Chapman Valley Locality North East

Special Control Area - Environment Special Control Area - Public Drinking Water Source Area