

Looking after all our water needs



Derby water reserves drinking water source protection plan Derby town water supply



Derby water reserves drinking water source protection plan

Derby town water supply

Department of Water

Water resource protection series

Report 98

June 2008

168 St Georges Terrace
Perth Western Australia 6000
Telephone +61 8 6364 7600
Facsimile +61 8 6364 7601
www.water.wa.gov.au

© Government of Western Australia 2008

June 2008

This work is copyright. You may download, display, print and reproduce this material in unaltered form only (retaining this notice) for your personal, non-commercial use or use within your organisation. Apart from any use as permitted under the *Copyright Act 1968*, all other rights are reserved. Requests and inquiries concerning reproduction and rights should be addressed to the Department of Water.

ISSN 978-1-921508-41-7 (print) ISSN 978-1-921508-42-4 (online)

ISBN 978-1-921508-47-9 (print) ISBN 978-1-921508-48-6 (online)

Acknowledgements

The Department of Water would like to thank the following for their contribution to this publication: Clint Roberts (Environmental Officer, Water Source Protection) and Kellie Loge (Natural Resource Management Officer, Kimberley Office) – report preparation and photographs, Stephen Watson (Program Manager, Water Source Protection) and Nigel Mantle (A/Branch Manager, Water Source Protection) – supervision, Kellie Loge – cover page photo, Bruce Zencich (Operations Manager, North West Region Water Corporation) and Brett Jago (Catchment Coordinator, North West Region, Water Corporation) – report liaison and Lin Ye (GIS officer, Department of Water) – drafting.

For more information about this report, contact the Department of Water, Water Source Protection officers listed above, or send your query to <drinkingwater@water.wa.gov.au>

Safe, good quality drinking water is important to all Western Australians

The Department of Water published the first Derby water reserve water source protection plan in 2001 to protect the quality of water used for the Derby town water supply. That plan has now been reviewed and updated to ensure the continued availability of safe, good quality drinking water.

Recent research and experience has shown that relying on treatment of drinking water to protect public health is less safe than a combination of catchment protection and treatment. Consistent with this finding, the *Australian drinking water guidelines* (NHMRC & NRMMC 2004) recommend a risk-based, multiple barrier approach to protect drinking water sources.

This plan supports the *Australian drinking water guideline's* approach and Department of Water policy. It is also consistent with the *Western Australian Planning Commission's 2003 Statement of planning policy 2.7: Public drinking water source policy.* It provides updated information on the location, size and significance of the drinking water resource.

Given the natural protection afforded to the water quality from this source, including the depth and confined nature, only the Water Corporation compounds surrounding each bore are to be proclaimed. Those compounds will be assigned a priority one (P1) classification.

Water Source Protection Branch Department of Water PO Box K822 Perth WA 6842

Facsimile: 08 6364 6516

For further information please contact:

Clint Roberts or Water Source Protection Branch

Tel: 08 6364 7544 Email: drinkingwater@water.wa.gov.au

Email: clint.roberts@water.wa.gov.au

Contents

C	onten	ts	٠. ١
Ρı	eface	9	vi
Sı	umma	ary	. ix
1	Drink	king water source overview	1
	1.1 1.2 1.3 1.4 1.5	Existing water supply system Water treatment Catchment details 1.3.1 Physiography 1.3.2 Climate 1.3.3 Hydrogeology Future water source requirements Protection and allocation 1.5.1 Existing water source protection 1.5.2 Current allocation licence	1 1 2 2 3
2	Wate	er quality monitoring and contamination risks	7
	2.12.22.3	Microbiological contaminants Health related chemicals Aesthetic characteristic	7
3	Land	d use and contamination risk	9
	3.1 F	Potential water quality risks	9
	3.2 E	Existing land uses	9
	3.3 F	Future land use	9
4	Cato	hment protection strategy	12
	4.1 4.2 4.3 4.4 4.5 4.6 4.7	Protection objectives Proclaimed area Priority areas Land-use planning Best management practices Surveillance and by-law enforcement Emergency response	12 12 14 14 14
		ommendations	
		dices	
		rynces and further reading	
	• •	ndices	
	-	dix A - Water quality	
Αį	opend	dix B - Photographs	20

Figures

Figure 1 Derby water reserves locality map	5
Figure 2 Derby water reserves	
Figure 3 Land use and tenure in the Derby water reserves	
Figure 4 Land use and tenure in the Derby water reserves magnified	
Figure 5 Priority areas for Derby water reserves.	

Preface

The Department of Water has prepared a drinking water source protection plan to assess risks to water quality within the Derby water reserves and to recommend management strategies to avoid, minimise or manage those risks. The Department of Water is committed to protecting drinking water source areas to meet public health requirements and ensure the supply of safe, good quality drinking water to consumers.

The Australian drinking water guidelines (NHMRC & NRMMC 2004) recommend a risk-based, multiple-barrier approach to protect public drinking water sources. Catchment protection is the first barrier, with subsequent barriers implemented at the water storage, treatment and distribution stages of a water supply system. Catchment protection requires an understanding of the catchment, the hazards and hazardous events that can compromise drinking water quality, and development of preventative strategies and operational controls to ensure the safest possible water supply.

This plan details the location and boundaries of the drinking water reserves, providing potable water to the Derby town water supply.

It replaces the Derby Water Reserve water source protection plan published in 2001, and provides information to state and local government land-use planners. It should also be recognised in the Derby town planning scheme, consistent with the Western Australian Planning Commission's *Statement of planning policy: Public drinking water source policy*.

The stages involved in preparing a drinking water source protection plan are:

Stages in development of a plan	Comment
Prepare first Derby water source protection plan	Published in 2001
After six years undertake a review of the 2001 Derby plan	Prepared following catchment survey, review of land- use changes, and assessment of water requirements.
Consultation	The level of consultation with stakeholders was limited due to the natural protection of this groundwater resource.
Publish updated drinking water source protection plan	Final plan published after considering advice received in submissions. Includes recommendations on how to protect water quality.

Summary

Derby is located approximately 2 400 kilometres north east of Perth, in the south east Kimberley Region of Western Australia.

The town of Derby is entirely dependent on groundwater for its water supply. Its groundwater is sourced from the Lower Erskine Sandstone Formation which is considered to be a confined aquifer system, situated at a minimum depth of approximately 200 metres from the surface.

The fact that this source is confined, and at depth, provides a natural protection for the water quality. This means that land-use planning within Derby is not constrained by the water quality protection measures.

The source is abstracted by five Water Corporation production bores which are located in a south east direction starting in the Derby townsite, each of the production bores has an approximate separation distance of one kilometre.

The old Derby water reserve used a combination of unconfined and confined groundwater sources. Under the recommendations made within the Derby water source protection plan published in 2001, the old Derby water reserve was abolished in 2003.

Currently, Derby does not have a proclaimed public drinking water source area.

The following strategies are recommended to maximise the protection of this public drinking water supply:

- The five existing production bores at Derby need to be proclaimed as water reserves under the Country Areas Water Supply Act 1947.
- The five water reserve boundaries and their priority one classification need to be recognised in the Shire of Derby–West Kimberley town planning scheme and other applicable schemes and strategies.
- The management principles outlined in this plan should be incorporated into the Shire of Derby–West Kimberley town planning scheme and other applicable land-use planning schemes and strategies.
- Best management practices for existing or future bore construction (or abstraction licensing) in close proximity to the five water reserves should be implemented.

1 Drinking water source overview

1.1 Existing water supply system

The Derby wellfield comprises five Water Corporation production bores located approximately one kilometre apart, which continue in a south east direction from the townsite. The five production bores use a confined aquifer system to supply the Derby town water supply. The bores are drilled into the Lower Erskine Sandstone Formation, to a maximum depth of 245 metres. The production bores are screened between 220 m to 240 m below the natural surface. The zone of groundwater abstraction is also confined by an extensive shale layer. The Erskine Sandstone Formation is a multilayered aquifer with shale interbeds, and is generally confined from above by the Munkayarra Shale. The location of the five production bores are shown in Figure 1 and Figure 2.

1.2 Water treatment

Raw water from the Derby production bores is pumped through the bore mains pipe to the treatment plant located on Knowsley St in the Derby townsite. The raw water is then aerated, chlorinated and fluoridated before being transferred to ground tank one (2250 kilolitre(kL)) and ground tank two (2500 kL). Water from ground tank two is then pumped to a 500 kL elevated tank, where it is distributed through the scheme reticulation system to consumers.

It should be recognised that although treatment and disinfection are essential barriers to ensure a safe, good quality drinking-water supply, catchment management is the fundamental first barrier for protecting water quality. This approach is endorsed by the *Australian drinking water guidelines* (NHMRC & NRMMC 2004) and reflects a risk-based, catchment to consumer, multiple-barrier approach for providing safe drinking water to consumers. The combination of catchment protection and treatment delivers a safer drinking water source than either barrier could achieve individually. The confined nature of this groundwater source, and depth of bores, provides significant natural protection of its water quality from land-use activities.

1.3 Catchment details

1.3.1 Physiography

The topography is gently undulating, the main features of which are the Grant Range and isolated erosion scarps, including The Sisters Plateau, Erskine Range in the east and the Reeves Hill – Dampier Hill Scarp in the west. The terrain is low lying in the north and rises about 150 metres Australian Height Datum south-west and southeast of King Sound. Widely spaced, easterly trending longitudinal sand dunes occur throughout the area. The main drainages for Derby are the Fitzroy, May, Meda and Fraser Rivers, and the Alexander and Hawkstone Creeks which are sustained by

groundwater. Ephemeral pools occur in claypans on the Dampier Peninsula and west of the Fitzroy River, and in the wetlands such as the Le Lievre Swamp. King Sound is fringed by mud flats which are covered by normal tides, and by silt plains which are inundated only by spring tides or after heavy rainfall (Smith, R. A 1992).

1.3.2 Climate

Derby has a tropical climate, consisting of hot wet summers and warm, dry winters. The annual average rainfall is 622.3 mm, with 85 per cent of the rainfall occurring from December through to March. Cyclonic low-pressure systems account for the high rainfall occurrence during the summer months. This is the contributing factor regarding the wide range in annual total rainfall, which can be between 129mm to 1200 mm. The mean maximum annual temperature is 33.9 °C, with a mean minimum annual temperature of 21.7 °C. Pan evaporation rates are approximately 3300 mm per annum, exceeding monthly rainfall.

1.3.3 Hydrogeology

The hydrogeology of the Derby area is well documented by Laws (Laws A.T 1989) and Smith (Smith, R. A 1992)

Derby is located in the northern part of the Canning Basin that comprises Phanerozoic sediments of approximately 8000 m in thickness at the Derby Peninsula.

The principal regional aquifers with potential for potable water supply are the Wallal Sandstone and the Erskine Sandstone Formations. Groundwater also occurs at depth in the Liveringa Group, Poole Sandstone and the Grant Group. Except for the Liveringa Group in the deep Derby town bore (600–700 m); these aquifers have only been exploited elsewhere in areas where they occur at shallow depths.

The Erskine Sandstone Formation can be divided into upper and lower sections. The lower section of the formation is mainly shale with minor interbedded sandstone while the upper section is mostly sandstone with minor shale (Laws A.T 1989). The shale interbeds, known as the Munkayarra shale, are considered to confine the lower Erskine Sandstone Formation (currently used for the Derby town water supply) from the upper section and act as an aquiclude between it and the Wallal sandstone. The Erskine Sandstone is about 200 m thick in the Derby area and rests on the Blina Shale that confines the aquifer from below.

The Erskine Formation is recharged well to the south and south east of Derby (greater than 20 km) where the aquifer is unconfined. Groundwater flow is generally in a northerly direction towards the May River.

1.4 Future water source requirements

Sustainable abstraction from the Lower Erskine Formation may require successive production bores to be established further inland to meet future water supply demand.

1.5 Protection and allocation

1.5.1 Existing water source protection

The Derby water reserve was proclaimed in 1979. Due to the shallow depth and unconfined nature for part of the source, the potential for contamination from surrounding land-use activities was considered a high risk. The water reserve was abolished in 2003 as recommended in the Derby water reserve water source protection plan published in 2001.

The current drinking water supply is sourced from a confined aquifer system. As a result, contamination of the source from land-use activities is dramatically reduced due to the confining layer and depth of the Lower Erskine Sandstone Formation.

Contamination risks are now considered to be minimal, except for the compound area immediately surrounding the production bores and inland movement of salt water. In order to protect the Derby town water supply from contamination, it is recommended that production bores 1/82, 1/86, 1/89, 1/99 and 1/04 and the compound areas that contain those bores be proclaimed as priority 1 source areas (Figure 5).

Inland migration of the salt water interface, including leakage from the overlying aquifer which is a result of the current abstraction rate of the Lower Erskine Sandstone Formation will require sufficient monitoring. Monitoring bores to measure the rate of inland movement of the salt water interface into the confined aquifer should be established in order to provide early detection of increased salt water intrusion into the Derby town water supply.

1.5.2 Current allocation licence

Water resource use and conservation in Western Australia is administered by the Department of Water in accordance with the *Rights in Water and Irrigation Act 1914*. Under this Act, the right to use and control surface water and groundwater is vested with the Crown. This Act requires licensing of groundwater abstraction within proclaimed groundwater areas.

The Derby groundwater resource lies within the Derby Groundwater Area, which was proclaimed in 1990 under the Rights in Water and Irrigation Act. The Water Corporation is licensed to draw 800 000 kilolitres (Groundwater Well Licences 62823(2) for bores 1/82, 1/86 and licence 62824(3) for bores 1/89, 1/99 and 1/04) per annum from the Derby wellfield for public water supply purposes.

Abstraction from the bore field may exceed this amount on the proviso that over a three year period the average abstraction for each licence does not exceed the 800 000 kL allocation.

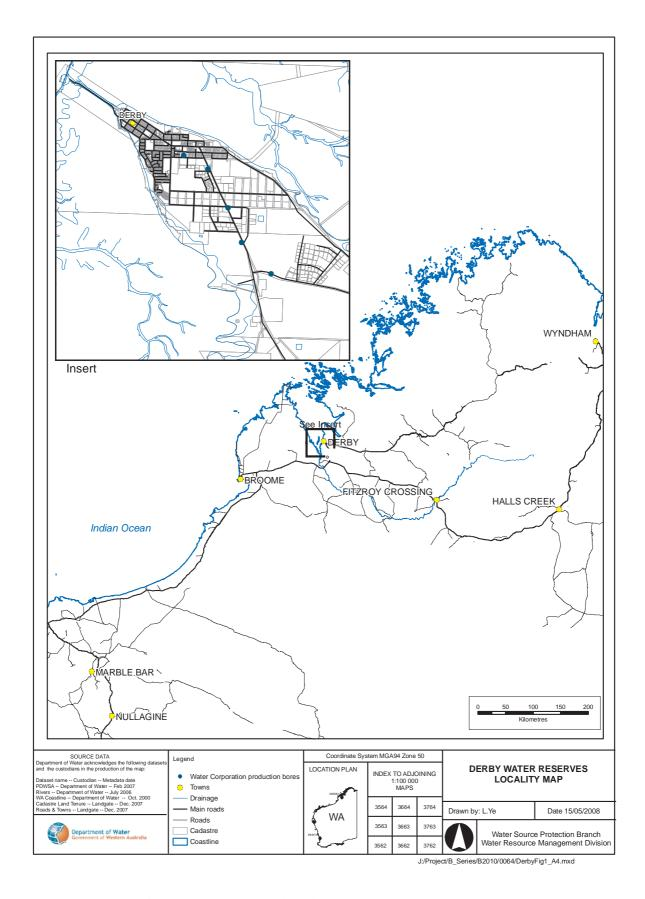


Figure 1 Derby water reserves locality map

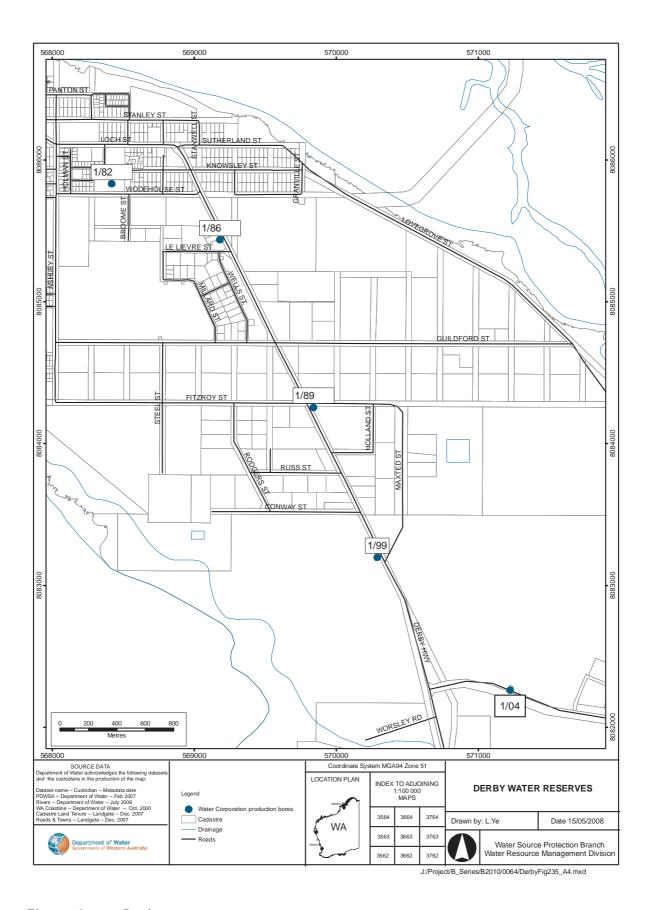


Figure 2 Derby water reserves

2 Water-quality monitoring and contamination risks

A wide range of chemical, physical and microbiological properties can have an impact on water quality and therefore affect the provision of safe, good quality, aesthetically acceptable drinking water to consumers.

The Water Corporation regularly monitors the raw-water quality from the Derby Water Reserve for microbiological contamination, health-related and aesthetic (non-health related) characteristics in accordance with the *Australian drinking water guidelines* (NHMRC & NRMMC 2004). Monitoring results are reviewed by an intergovernmental committee, chaired by the Department of Health, called the Advisory Committee for the Purity of Water.

A water quality summary for the Derby Water Reserve from May 2003 to May 2008 is presented in Appendix A. For more information on water quality, see the Water Corporation's most recent Drinking water quality annual report at www.watercorporation.com.au > Water > Water quality > Latest report > Drinking water quality annual report.

Contamination risks relevant to the Derby water reserves are described below.

2.1 Microbiological contaminants

Pathogens are types of micro-organisms that are capable of causing diseases. These include bacteria, protozoa and viruses. In water supplies, pathogens that can cause illness are mostly found in the faeces of humans and domestic animals.

There are a number of pathogens that are commonly known to contaminate water supplies worldwide. These include bacteria (e.g. *Salmonella*, *Escherichia coli* and *Cholera*), protozoa (e.g. *cryptosporidium*, *giardia*) and viruses. *Escherichia coli* counts are a way of measuring these pathogens and are an indicator of faecal contamination.

Microbiological contaminants were detected at low levels for 6 per cent of samples in the raw water from Derby bore fields between 2003 and 2008 (Appendix A).

2.2 Health-related chemicals

A number of chemicals (organic and inorganic) are of concern in drinking-water from a health perspective because they are potentially toxic to humans. Chemicals usually occur in drinking water sources attached to suspended material, such as soil particles, and may result from natural leaching from mineral deposits or from different land uses (NHMRC & NRMMC, 2004b).

The concentrations of all elements detected did not exceed the health guideline of the *Australian drinking water guidelines* (NHMRC & NRMMC 2004). All detected health related chemical parameters are at levels that pose no health concern (Table 2, Appendix A).

2.3 Aesthetic characteristics

Impurities in drinking water can affect the aesthetic qualities of water such as its appearance, taste, smell and feel. Such impurities are not necessarily hazardous to human health; for example, water that is cloudy and has a distinctive colour may not be harmful (NHMRC & NRMMC, 2004b).

Aesthetically, the raw water from Derby bore fields has at times contained high levels of iron and manganese. Levels for turbidity and pH have also exceeded Australian drinking water guideline values. Following treatment all aesthetic guideline levels in the reticulated supply comply with the 1996 *Australian drinking water guidelines* (NHMRC & NRMMC) (Table 1, Appendix A).

3 Land use and contamination risk

3.1 Potential water-quality risks

Under the provisions of section 26D and 5C of the *Rights in Water and Irrigation Act* 1914, a licence is required to construct a bore or extract water within a proclaimed groundwater area. The Derby water reserves and surrounding areas are within the Derby Groundwater Area. It should be noted that any future bores drilled in close proximity to a drinking water source bore have the potential to contaminate the drinking water source. Through the Department of Water's bore application and assessment process it is important to ensure that private bores are appropriately located and constructed in order to prevent contamination and other impacts on the public drinking water source. All bores should be constructed in accordance with *Minimum Construction Requirements for Water Bores in Australia* (National Minimum Bore Specifications Committee 2003).

3.2 Existing land uses

The five Derby water reserves consist of separate compounds containing each of the production bores. Bore compounds 1/82, 1/99 and 1/04 are located on Crown Reserve, of which land is managed by the Water Corporation (1/82 and 1/99) and the Shire of Derby-West Kimberley (1/04). Bore compound 1/86 and 1/89 are located on freehold land managed through the Minister for Water Resources (1/86) and without a current management order (1/89) (Figure 3 and 4).

3.3 Future land uses

The Shire of Derby–West Kimberley town planning scheme No. 5 (version 1), was published in October 2007. The zones and reserves for each of the water reserves depicted in the Derby town planning scheme vary. Bore compound 1/82 is planned for a public use reserve. Bore compound 1/86 is planned for light industrial zoning. Bore compounds 1/89 and 1/04 are planned for rural zoning and bore compound 1/99 is planned for a parks and recreation reserve. The Derby town planning scheme should reflect all the water reserves as public purpose reserves. These should be denoted as water supply or Water Corporation for bore compounds 1/82 and 1/99 as per the management order. Contamination from land uses is negligible, due to the confining nature of the Lower Erskine Sandstone Formation. The water reserves should be reflected as public purpose reserves to ensure their location and significance is properly recoded.

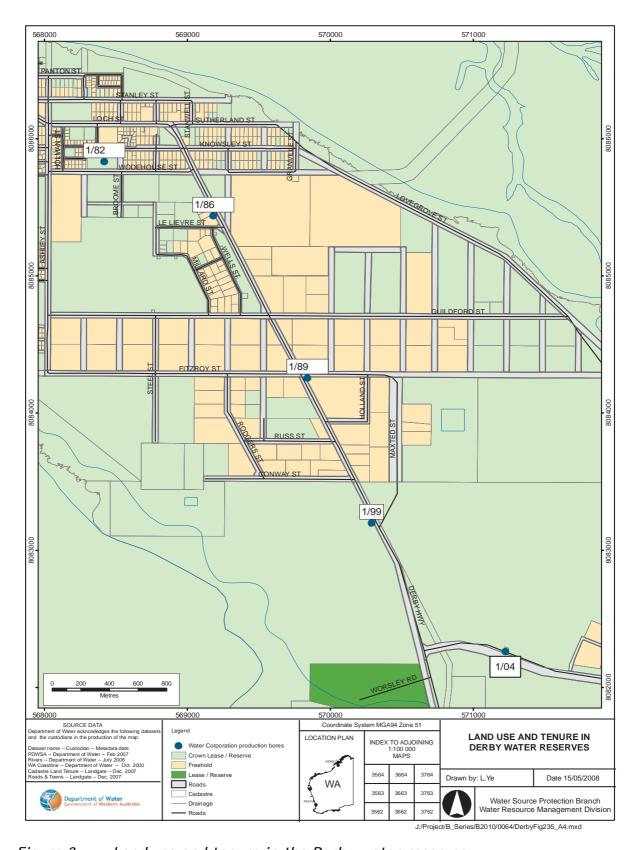


Figure 3 Land use and tenure in the Derby water reserves

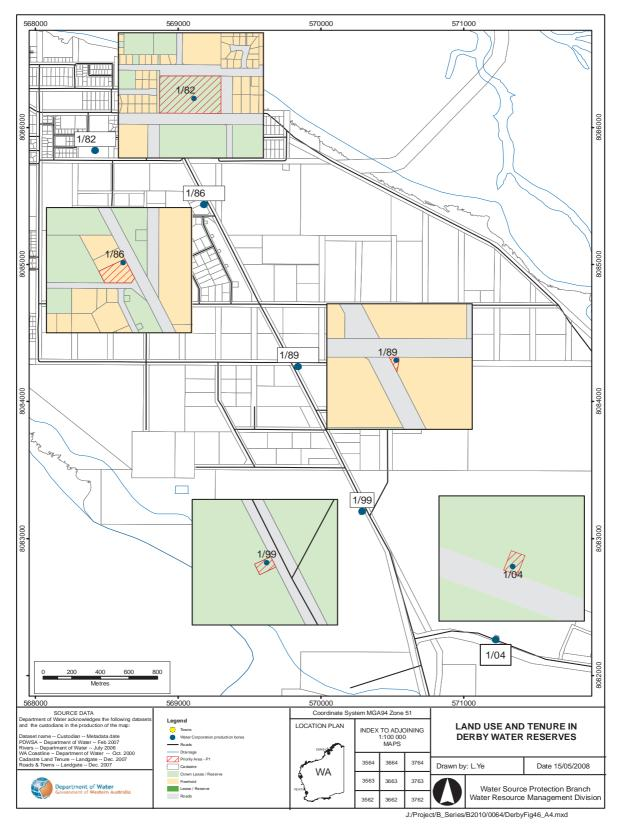


Figure 4 Land use and tenure in the Derby water reserves magnified

4 Catchment protection strategy

4.1 Protection objectives

The objective of this plan is to protect the drinking water source areas in order to ensure safe drinking water is supplied to the town of Derby. Existing approved land uses around the water reserves can continue.

The boundaries for the Derby water reserves have been assigned to ensure consistency with this Department's current framework for public drinking water source protection. The boundaries of each water reserve reflect the land tenure, the strategic importance of the water source, land use and zoning.

4.2 Proclaimed area

The Derby water reserve was proclaimed in 1979 under the *Country Areas Water Supply Act 1947* for the purpose of protecting the public drinking water source from potential contamination. The Derby water reserve was de-proclaimed in December 2003 as recommended by the Derby water reserve drinking water source protection plan published in 2001.

The five Derby water reserves (Figure 5) are recommended for proclamation under the *Country Areas Water Supply Act 1947* to ensure their location and significance is recorded.

4.3 Priority areas

The risk of contamination from existing and proposed land uses is negligible as a result of the depth to the aquifer (200 m), depth and construction of the bores, and the confined nature of the aquifer. Accordingly a wellhead protection zone is not proposed. There will be a priority 1 classification within each of the five Derby water reserves. (Figure 5).

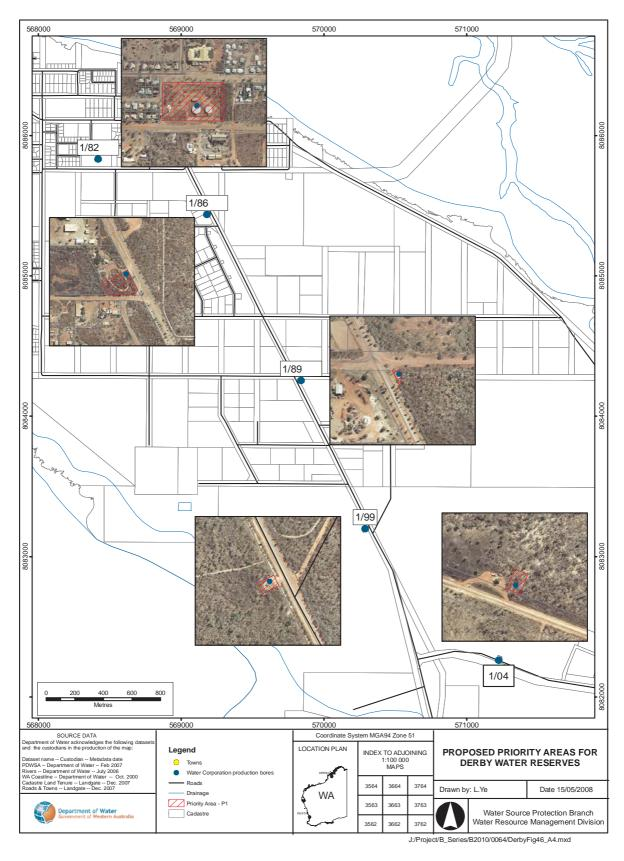


Figure 5 Priority areas and coincidental wellhead protection zones for Derby water reserves

4.4 Land-use planning

It is recognised under the *State Planning Strategy* (Western Australian Planning Commission, 1997) that the establishment of appropriate protection mechanisms in statutory land-use planning processes is necessary to secure the long-term protection of drinking water sources. As outlined in *Statement of planning policy:* public drinking water source policy (Western Australian Planning Commission, 2003) it is appropriate that the Derby water reserves, and their priority one classifications be recognised in the Shire of Derby-West Kimberley town planning scheme.

4.5 Best management practices

There are opportunities to significantly reduce risks to water quality by carefully considering design and management practices. The adoption of best management practices for land uses will continue to be encouraged to help protect water quality. On freehold land, the Department of Water aims to work with landowners to achieve best management practices for water quality protection by providing management advice.

There are guidelines available for many land uses in the form of industry codes of practice, environmental guidelines or water quality protection notes. These have been developed in consultation with stakeholders such as industry groups, producers, state government agencies and technical advisers. The guidelines help managers reduce the risk of their operations causing unacceptable water quality impacts. They are recommended as best practice for water quality protection.

Education and awareness (e.g. signage and information) are other key mechanisms for water quality protection, especially for those people visiting the area who are unfamiliar with the Derby water reserves. A brochure will be produced once this plan is endorsed describing the Derby water reserves and their location and the main threats. This brochure will be available to the community and will inform people in simple terms about the drinking water source, its location and significance.

4.6 Surveillance and by-law enforcement

The quality of public drinking water sources within country areas of the state is protected under the *Country Areas Water Supply Act 1947*. Gazettal of these areas allows existing by-laws to be applied to protect water quality.

The Department of Water considers by-law enforcement, through surveillance of land-use activities in public drinking water source areas, as an important mechanism to protect water quality.

Signs are erected around public drinking water source area boundaries to educate the public and to advise of activities that are prohibited or regulated. This plan

recommends delegation of surveillance and by-law enforcement to the Water Corporation is continued.

4.7 Emergency response

Escape of contaminants during unforeseen incidents and the use of chemicals during emergency responses can result in water contamination. The Shire of Derby-West Kimberley Local Emergency Management Committee through the Kimberley Emergency Management District should be familiar with the location and purpose of the Derby water reserves. A locality plan should be provided to the fire and rescue services headquarters for the Hazardous Materials Emergency Advisory Team. Department of Environment and Conservation is the lead agency for wildfire control management for the majority of the Water Reserve that is outside of the gazetted fire emergency response zone. Water Corporation should have an advisory role to any incident requiring action from the Hazardous Materials Emergency Advisory Team in the Derby water reserves.

Personnel who deal with hazardous material incidents within the area should have access to a map of the Derby water reserves.

5 Recommendations

- 1 The Derby water reserves should be proclaimed under the *Country Areas Water Supply Act 1947*. (Department of Water).
- 2 The Shire of Derby-West Kimberley town planning scheme should incorporate this plan and reflect the identified Derby water reserves, and priority 1 areas in accordance with State Planning Policy 2.7 *Public Drinking Water Source Policy* (Shire of Derby-West Kimberley).
- 3 Incidents covered by WESTPLAN HAZMAT in the Derby water reserves should be addressed through the following:
 - the Derby Local Emergency Management Committee should be aware of the location and purpose of the Derby water reserves
 - the locality plan for the Derby water reserves is provided to the Fire and Rescue headquarters for the Hazardous Materials Emergency Advisory Team
 - the Water Corporation provides an advisory role during incidents in the Derby water reserves
 - personnel dealing with the Western Australian Plan for Hazardous Materials incidents in the area have ready access to a locality map of the Derby water reserves and information to help them recognise the potential impacts of spills on drinking water quality.

(Department of Water; Water Corporation)

- 4 Signs should be erected along the boundaries of the Derby water reserves to promote awareness of Derby's drinking water quality resource. Signs should include an emergency contact telephone number (Water Corporation).
- 5 A review of this plan should be undertaken after five years (Department of Water).
- 6 Inland migration of the salt water interface should be monitored sufficiently by the Water Corporation, to safe guard against over allocation and the resulting loss of production bores to salinity.
- 7 Any proposed future abstraction bores (using the confined aquifer) in a 500 m radius of a Derby water reserve, should be assessed to determine contamination risks to the drinking water source area through the groundwater licence application process.

Appendices

Appendix A - Water quality

The Water Corporation has monitored the raw (source) water quality from the Derby water reserves in accordance with the *Australian drinking water guidelines* (NHMRC & NRMMC 2004) and interpretations agreed to with the Department of Health. The raw water is regularly monitored for:

- aesthetic related characteristics (non-health related)
- health related characteristics
 - health related chemicals
 - microbiological contaminants.

Following is data representative of the quality of raw water in the Derby water reserves. In the absence of specific guidelines for raw water quality, the results have been compared with *Australian drinking water guidelines* (NHMRC & NRMMC 2004) values set for drinking water, which defines the quality requirements at the customers tap. Results that exceed *Australian drinking water guidelines* (NHMRC & NRMMC 2004) have been highlighted to give an indication of potential raw water quality issues associated with this source.

It is important to appreciate that the raw water data presented does not represent the quality of drinking water distributed to the public. Barriers such as storage and water treatment, to name a few, exist downstream of the raw water to ensure it meets the requirements of *Australian drinking water guidelines* (NHMRC & NRMMC 2004). For more information on the quality of drinking water supplied to Derby refer to the most recent Water Corporation Drinking Water Quality Annual Report at: http://www.watercorporation.com.au/W/waterquality_annualreport.cfm?uid=2377-9937-9579-7091.

Aesthetic-related characteristics

Aesthetic water quality analyses for raw water from the Derby water reserves are summarised in Table 1.

The values are taken from ongoing monitoring for the period May 2003 to May 2008. All values are in milligrams per litre (mg/L) unless stated otherwise. Any water quality parameters that have been detected are reported, those that have on occasion exceeded the *Australian drinking water guidelines* (NHMRC & NRMMC 2004) are highlighted.

Table 1 Aesthetic-related detections for Derby Borefield

Parameter	Units	Units Australian	Derby raw water		
		drinking water guidelines aesthetic guideline value*	Range	Median	
Aluminium unfiltered	mg/L	NA	<0.008 - 0.085	<0.008	
Colour - true	TCU	15	<1 - 12	3	
Conductivity at 25°C	mS/m	NA	<1 - 77	67	
Iron unfiltered	mg/L	0.3	0.006 - <mark>5</mark>	0.22	
Manganese unfiltered	mg/L	0.1	<0.002 - <mark>0.16</mark>	0.01	
рН	NOUNIT	6.5 - 8.5	6.48 - 7.97	7.645	
Turbidity	NTU	5	<0.1 - <mark>85</mark>	0.2	

^{*}An aesthetic guideline value is the concentration or measure of a water quality characteristic that is associated with good quality water.

Health related characteristics

Health parameters

Raw water from the Derby bore field is analysed for health related chemicals including inorganics, heavy metals and pesticides. Health related water quality parameters that have been measured at detectable levels in the source between May 2003 and May 2008 are summarised in Table 2. Any parameters that have on occasion exceeded the *Australian drinking water guidelines* (NHMRC & NRMMC 2004) are highlighted.

Table 2 Health related detections for Derby Bore field

Parameter	Units	Australian drinking water guidelines health guideline value*	Derby ra Range	w water Median
Barium [†]	mg/L	0.7	0.02 - 0.025	0.0225
Boron [†]	mg/L	4	0.5 - 0.56	0.53
Fluoride	mg/L	1.5	0.3 - 0.6	0.5
lodide [†]	mg/L	0.1	0.06 - 0.08	0.07
Molybdenum [†]	mg/L	0.05	0.0005	0.0005

^{*}A health guideline value is the concentration or measure of a water quality characteristic that, based on present knowledge, does not result in any significant risk to the health of the consumer over a lifetime of consumption (NHRMC & ARMCANZ, 1996). *Description of the consumer over a lifetime of consumption (NHRMC & ARMCANZ, 1996). *Description of the consumer over a lifetime of consumption (NHRMC & ARMCANZ, 1996). *Description of the consumer over a lifetime of consumption over a lifetime of consumption (NHRMC & ARMCANZ, 1996). *Description over a lifetime of consumption over a lifetime over a

Microbiological contaminants

Microbiological testing of raw water samples from the Derby bore field is currently conducted on a monthly basis. *Escherichia coli* counts are used as an indicator of the degree of recent faecal contamination of the raw water from warm-blooded animals. A detection of *Escherichia coli* in raw water abstracted from any bore may indicate possible contamination of faecal material through ingress in the bore, or recharge through to the aquifer (depending on aquifer type).

During the reviewed period of May 2003 to May 2008, positive *Escherichia coli* counts were recorded in approximately six per cent of samples collected from the bore field. This low occurrence of *Escherichia coli* detections is indicative of minimal contamination of the groundwater from faecal sources.

Appendix B - Photographs

Photo 1 Derby water reserve 1/82



Photo 2 Derby water reserve 1/86



Photo 3 Derby water reserve 1/89



Photo 4 Derby water reserve 1/99



Photo 5 Derby water reserve 1/04



Glossary

The pumping of groundwater from an aquifer, or the removal of Abstraction

water from a waterway or water body.

Adsorb Accumulate on the surface.

The Australian drinking water guidelines, outlining acceptable **ADWG**

criteria for the quality of drinking water in Australia.

Aesthetic guideline

A water-quality criteria in the Australian drinking water guidelines

associated with acceptability of water to the consumer e.g. appearance, taste and odour (NHMRC & NRMMC, 2004).

Australian Height Datum is the height of land in metres above AHD

mean sea level. For example, this is +0.026 m at Fremantle.

The quantity of water permitted to be abstracted by a licencee, Allocation

usually specified in kilolitres per annum (kL/a).

Anisotropic Having different properties in different directions.

ANZECC Australian and New Zealand Environment Conservation Council.

A subsurface rock, soil or sediment unit that does not yield useful Aquiclude

quantities of water.

A geological formation or group of formations able to receive, store **Aquifer**

and transmit significant quantities of water.

Agriculture and Resource Management Council of Australia and ARMCANZ

New Zealand.

To increase the available water within a storage dam by pumping Augment

back water from a secondary storage/reservoir dam.

A narrow, lined hole, also known as a well, drilled to monitor or **Bore**

draw groundwater.

Bore field A group of bores to monitor or withdraw groundwater.

Colony forming units. A measure of pathogen contamination in Cfu

water.

An aquifer that is confined between non-porous rock formations Confined aquifer

(such as shale and siltstone) and therefore contains water under

pressure.

DEC

EC

guideline

Leaching/

leachate

The Department of Environment and Conservation was

established on 1 July 2006, bringing together the Department of

Environment (DoE) and the Department of Conservation and Land

Management (CALM).

Pollution originating from a widespread area, e.g. urban Diffuse source

stormwater runoff; agricultural infiltration.

The liquid, solid or gaseous wastes discharged by a process, **Effluent**

treated or untreated.

Electrical conductivity. This estimates the volume of total dissolved

solids (TDS), or the total volume of dissolved ions in a solution

(water) corrected to 25° C. Measurement units include milliSiemens per metre and microSiemens per centimetre.

GL Gigalitre (1 000 000 000 litres) or one million kilolitres

ha Hectare (a measure of area)

HAZMAT Hazardous materials

A water-quality criteria in the Australian drinking water guidelines Health associated with human health that, based on present knowledge,

does not result in any significant risk to the consumer over a

lifetime of consumption (NHMRC & NRMMC 2004).

A class of compounds containing only hydrogen and carbon, such **Hydrocarbons**

as methane, ethylene, acetylene and benzene. Fossil fuels such

as oil, petroleum and natural gas all contain hydrocarbons.

The study of groundwater, especially relating to the distribution of Hydrogeology

aguifers, groundwater flow and groundwater quality.

kL Kilolitre (1 000 litres) or one cubic metre

km Kilometre (1 000 metres)

km² Square kilometre (a measure of area) = one million square metres

The process by which materials such as organic matter and

mineral salts are washed out of a layer of soil or dumped material by being dissolved or suspended in percolating rainwater. The material washed out is known as leachate. Leachate can pollute

groundwater and waterways.

LEMC Local Emergency Management Committee.

m Metres

mg/L Milligram per litre (0.001 grams per litre) as a measurement of a

total dissolved solid in a solution.

mL Millilitre

ML Megalitre (1 000 000 litres = one million litres)

mm Millimetre

Nutrients

Pathogen

Perched

MPN Most probable number (a measure of microbiological

contamination).

mSv Millisievert is a measure of annual radiological dose, with a natural

dose equivalent to 2mSv/yr.

NHMRC National Health and Medical Research Council

NRMMC Natural Resource Management Ministerial Council

NTU Nephelometric turbidity units are a measure of turbidity in water.

Nutrient load The amount of nutrient reaching the waterway over a given

timeframe (usually per year) from its catchment area.

Minerals dissolved in water, particularly inorganic compounds of nitrogen (nitrate and ammonia) and phosphorous (phosphate)

which provide nutrition (food) for plant growth. Total nutrient levels

include the inorganic forms of an element plus any bound in

organic molecules.

A disease producing organism that can cause sickness and

sometimes death through the consumption of water, including

bacteria (such as Escherichia coli), protozoa (such as

cryptosporidium and giardia) and viruses.

An unconfined aquifer, often ephemeral or seasonal, perched on

top of an impermeable horizon near the land surface and

separated from deeper groundwater by an unsaturated zone.

Collective name for a variety of insecticides, fungicides,

Pesticides herbicides, algicides, fumigants and rodenticides used to kill

organisms.

pH A logarithmic scale for expressing the acidity or alkalinity of a

solution. A pH below seven indicates an acidic solution and above

seven indicates an alkaline solution.

Point source pollution

Pollution originating from a specific localised source, e.g. sewage

or effluent discharge; industrial waste discharge.

Pollution

Water pollution occurs when waste products or other substances, e.g. effluent, litter, refuse, sewage or contaminated runoff, change

the physical, chemical, biological or thermal properties of the

water, adversely affecting water quality, living species and

beneficial uses.

PSC 88

A state government circular produced by the Department of Health

providing guidance on appropriate herbicide use within water

catchment areas.

Public drinking water source area (PDWSA) Includes all underground water pollution control areas, catchment areas and water reserves constituted under the *Metropolitan* Water Supply Sewerage and Drainage Act 1909 and the Country

Areas Water Supply Act 1947.

Recharge

Water infiltrating to replenish an aquifer.

An area through which water from a groundwater catchment percolates to replenish (recharge) an aquifer. An unconfined

Recharge area

aquifer is recharged by rainfall throughout its distribution. Confined aquifers are recharged in specific areas where water leaks from overlying aquifers, or where the aquifer rises to meet the surface.

Reservoir

A reservoir, dam, tank, pond or lake that forms part of any public

water supply works.

Reservoir protection zone (RPZ)

A buffer measured from the high-water mark of a drinking water reservoir, and inclusive of the reservoir (usually two km). This is referred to as a prohibited zone under the *Metropolitan Water*

Supply, Sewerage and Drainage Act By-laws 1981.

Run of the river scheme

A scheme that takes water from a flowing river. Water is taken directly from the source and there is no detention time (storage).

Runoff

Water that flows over the surface from a catchment area, including

streams.

Scheme supply

Water diverted from a source or sources by a water authority or private company and supplied via a distribution network to

customers for urban, industrial or irrigation use.

Semi-confined	
aquifer	

A semi-confined or leaky aquifer is saturated and bounded above by a semi-permeable layer and below by a layer that is either impermeable or semi-permeable.

Stormwater

Rainwater which has run off the ground surface, roads, paved areas etc, and is usually carried away by drains.

TCU

True colour units (a measure of degree of colour in water).

TDS

Total dissolved solids: a measurement of ions in solution, such as

salts in water.

TFSS

Total filterable solids by summation.

Treatment

Application of techniques such as settlement, filtration and chlorination to render water suitable for specific purposes, including drinking and discharge to the environment.

Turbidity

The cloudiness or haziness of water caused by the presence of fine suspended matter.

Unconfined aquifer

An aquifer in which the upper surface of water is lower than the top of the aquifer itself. The upper surface of the groundwater within the aquifer is called the watertable.

Wastewater

Water that has been used for some purpose and would normally be treated and discarded. Wastewater usually contains significant quantities of pollutant.

Water quality

The physical, chemical and biological measures of water.

Water reserve

An area proclaimed under the *Country Areas Water Supply Act* 1947 or the *Metropolitan Water Supply Sewerage and Drainage Act* 1909 for the purposes of protecting a drinking water supply.

Watertable

The upper saturated level of the unconfined groundwater.

Well field

A group of bores to monitor or withdraw groundwater.

Wellhead

The top of a well (or bore) used to draw groundwater. A wellhead protection zone is usually declared around wellheads in drinking water areas to protect the water source from contamination.

WESTPLAN HAZMAT Western Australian Plan for Hazardous Materials.

References and further reading

- Agriculture and Resource Management Council of Australia and New Zealand (ARMCANZ) & Australian and New Zealand Environment and Conservation Council (ANZECC) 1996, *Draft Rural Land Uses and Water Quality A Community Resource Document*, ARMCANZ & ANZECC, Canberra.
- Department of Health 2007, *Use of Herbicides in Water Catchment Areas*, Circular No: PSC 88, February 2007, Department of Health, Perth.
- Department of Water Various dates, Water Quality Protection Notes *Various titles*, Department of Water, Perth, available <www.water.wa.gov.au> Water Quality > Publications > Water Quality Protection Notes.
- Geldreich E.E. 1996, *Pathogenic Agents in Freshwater Resources*, Hydrological Processes, Volume 10, pp 315-333, 1996.
- Government of Western Australia 1914, *Rights in Water and Irrigation Act*, Reprinted under the *Reprints Act 1984* as at 1 February 2008, available http://www.slp.wa.gov.au/legislation/statutes.nsf/default.html.
- Government of Western Australia 1947, Country Areas Water Supply Act, reprinted under the Reprints Act 1984 as at 1 February 2008, available http://www.slp.wa.gov.au/legislation/statutes.nsf/default.html.
- Hrudey, SE & Hrudey, EJ 2004, Safe Drinking Water Lessons from Recent Outbreaks in Affluent Nations, IWA Publishing, London.
- Laws, A.T. 1989, *The Derby regional groundwater investigation 1987*, Geological survey of Western Australia.
- National Health and Medical Research Council (NHMRC) & Natural Resource Management Ministerial Council (NRMMC) 2004, National Water Quality Management Strategy: Australian drinking water guidelines, Australian Government, Canberra, available www.nhmrc.gov.au/publications/synopses/eh19syn.htm.
- NHMRC & NRMMC 2004b, Water Made Clear A consumer guide to accompany the Australian Drinking Water Guidelines 2004, Australian Government, Canberra.
- National Minimum Bore Specifications Committee 2003, *Minimum construction requirements for water bores in Australia*, 2nd edn, Land and Water Biodiversity Committee, Queensland, available http://portal.water.wa.gov.au/portal/page/portal/LicensingWaterIndustryServices/Licensing/Publications/Content/MCRWBA.pdf.

- State Emergency Management Committee 2005, *Policy Statement No.7 Western Australian Emergency Management Arrangements*, Government of Western Australia, Perth.
- Smith, R. A. 1992, *Explanatory notes on the Derby 1:250 000 hydrogeological sheet / by R.A. Smith*, Geological Survey of Western Australia, Perth W.A.
- Water and Rivers Commission 2000, Statewide Policy No.2 *Pesticide Use in Public Drinking Water Source Areas*, Water and Rivers Commission, Perth, available www.water.wa.gov.au > Policies > Statewide Policies.
- Water and Rivers Commission 2003, Statewide Policy No.13 *Policy and Guidelines* for Recreation within Public Drinking Water Source Areas on Crown Land, Water and Rivers Commission, Perth, available <www.water.wa.gov.au> > Policies > Statewide Policies.
- Water Corporation 2006, *SG097 Source Protection Operations Manual*, Water Corporation, Perth.
- Western Australian Planning Commission 1997, *State Planning Strategy*, State Government of Western Australia, Perth, available www.wapc.wa.gov.au/Publications/52.aspx>.
- Western Australian Planning Commission 2003, Statement of Planning Policy 2.7 *Public Drinking Water Source Policy*, Government Gazette WA, 10 June 2003, pp. 2077-82, Government of Western Australia, Perth, available www.wapc.wa.gov.au/Publications/149.aspx>.
- Western Australian Planning Commission 2006, State Planning Policy 2.9 *Water Resources*, Government Gazette WA, 19 December 2006, pp. 5707-22 Government of Western Australia, Perth, available http://www.wapc.wa.gov.au/Publications/1281.aspx.
- World Health Organisation 1996, Guidelines for Drinking-Water Quality Volume 2 Health Criteria and Other Supporting Information, 2nd edn, World Health Organisation, Geneva, available www.who.int/water_sanitation_health/dwq/en/2edvol2p1.pdf.

