Quarterly performance report

Land use planning

1 October to 31 December 2012

January 2013





Department of Environment and Conservation 168 St Georges Terrace Perth WA 6000 Phone: +61-8-6467 5000

Phone: +61-8-6467 500 Fax: +61-8-6467 5562 www.dec.wa.gov.au

© Government of Western Australia 2013

January 2013

All material is the copyright of the Department of Environment and Conservation. No part of the contents of the publication may be reproduced without the consent of this agency.

Questions regarding this report should be directed to: Land Planning Program Department of Environment and Conservation Locked Bag 104 Bentley Delivery Centre Western Australia 6983 Phone: (08) 9423 2983

Email: sean.walsh@dec.wa.gov.au

Contents

Purpose of report	1
Environmental planning advice	1
Timeframes	1
Planning proposals received	2
Subdivision applications	3
Condition clearance requests	5
Figures	
Figure 1 Subdivision applications received from WAPC (South West and Swan regions)	3
Figure 2 Average response time for subdivision applications (South West and Swan regions)	4
Figure 3 Clearance requests received (South West and Swan regions)	5
Figure 4 Average response time for clearance requests (South West and Swan regions)	6
Figure 5 Clearance requests between January 2012 and December 2012 grouped by response time (South West and Swan regions)	6
Tables	
Table 1 Planning proposals received by the South West and Swan regions from 1 October to 31 December 2012	2

Purpose of report

This report, prepared by the Land Planning Program, provides statistics on responses to requests for environmental advice on planning and development applications received by the South West and Swan regions of the Department of Environment and Conservation (DEC). These regions receive approximately 80 per cent of all planning referrals to DEC. Over time, data for other DEC regions will be included in this report.

Environmental planning advice

Western Australia's land use planning system coordinates planning, land use and development through the review, approval and monitoring of planning schemes, policies, strategies, structure plans and subdivision and development applications. Land use planning policy and decision-making are largely the responsibility of the Western Australian Planning Commission (WAPC), the Department of Planning, local governments and redevelopment authorities.

DEC has an important role in advising land use planning decision-makers on environmental planning issues relating to nature conservation, DEC-managed areas, site contamination and pollution management. Requests for advice are mainly received from WAPC, followed by local government authorities and other government agencies. Advice is coordinated by staff in DEC regions. Further information on the department's role in land use planning can be found at www.dec.wa.gov.au.

Timeframes

The timeframe for planning advice commences from the date a planning proposal is received and ends on the date that written advice is provided by the department. Advice may consist of technical information, the significance of impacts on the environment, recommendations for changes to a plan or report, conditions to be placed on the proposal, advice that a proposal is unacceptable in its current form, or advice that there are no specific issues requiring DEC advice.

The timeframe for a response is defined by the planning authority that refers the proposal, and this varies depending on the type of proposal. The DEC target timeframe is generally to respond within the specified timeframe.

1

Planning proposals received

The approximate number of planning proposals received by the South West and Swan regions, grouped into the main categories of referral, was as follows:

Table 1 Planning proposals received by the South West and Swan regions from 1 October to 31 December 2012

Region	Development application	Planning scheme/ amendment	Structure plan/ planning strategy	Subdivision	Utilities, infrastructure and roads	Total
South West	29	15	6	43	4	97
Swan	103	25	27	94	12	261
TOTAL	132	40	33	137	16	358

Note: a number of other types of referrals that are received by DEC are not included in the table above.

Subdivision applications

Subdivision applications from WAPC represent the most common type of planning proposal sent to DEC. These applications have a statutory 42-day requirement for a response by referral agencies such as DEC. The figure below summarises the combined monthly total of subdivision referrals received by South West and Swan regions during the previous 12 months.

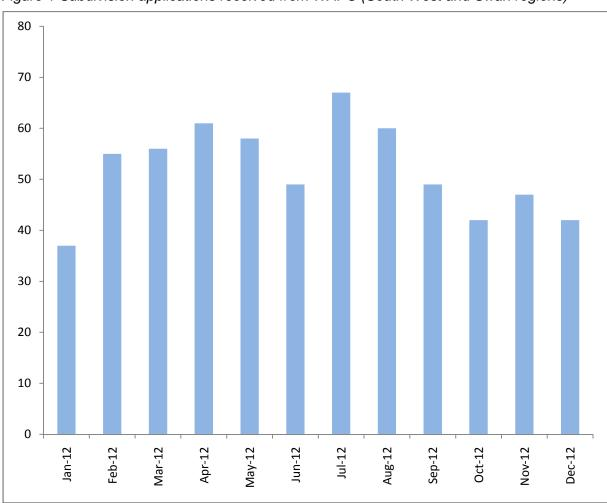
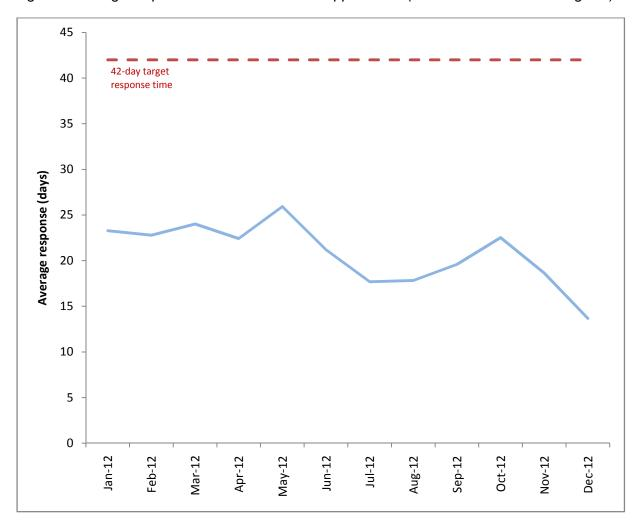


Figure 1 Subdivision applications received from WAPC (South West and Swan regions)

Figure 2 summarises the average number of days taken to respond to subdivision referrals received by the South West and Swan regions during the previous 12 months.

Figure 2 Average response time for subdivision applications (South West and Swan regions)



Condition clearance requests

Where approval to subdivide is granted by WAPC, conditions may be applied. Conditions are allotted a clearing authority (such as DEC) to assess whether conditions have been fulfilled and to provide clearance of each. Typical conditions requiring clearance by DEC include the preparation and implementation of management plans for environmentally sensitive areas. The figure below summarises the combined monthly total of clearance requests received by the South West and Swan regions during the previous 12 months. A single clearance request may apply to multiple conditions.

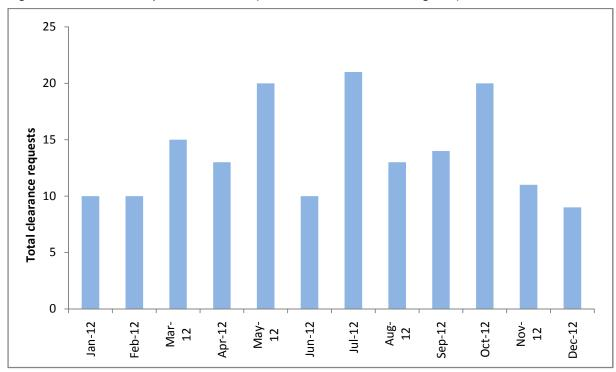


Figure 3 Clearance requests received (South West and Swan regions)

The figures below summarise the approximate number of days taken to process clearance requests during the previous 12-month period. Assessment time includes time taken by applicants to provide additional information if required by DEC before a clearance can be issued.

Figure 4 Average response time for clearance requests (South West and Swan regions)

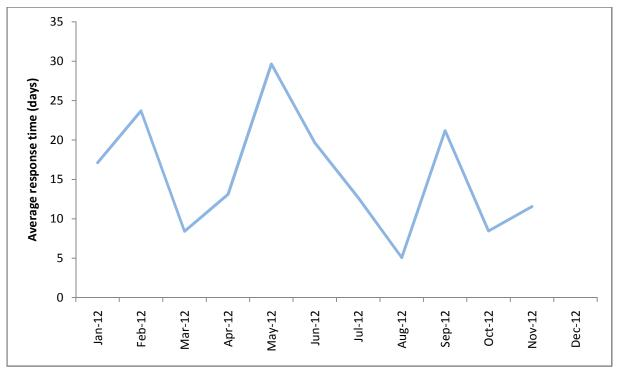


Figure 5 Clearance requests between January 2012 and December 2012 grouped by response time (South West and Swan regions)

